Intersection Vehicle Traffic Count Data



Major Road: Cordova Bay Rd Minor Road: Galey Way

Municipality: District of Saanich

File Name: 1012903 - Cordova Bay Rd and Galey Way.xlsx

Location #: TIN001609 **Count ID:** 2022019

Date: October 18, 2022

Day-of-week: Tuesday

Intersection Type: 3-leg
Signalized: Tuesday

Clear and Sunny,

Weather: 24°

Vehicle Classification: Car, Trucks, Pedestrian, Bikes

Time of Day	Start	End	Duration
AM	07:30	09:30	02:00
MD	•	-	-
PM	14:00	18:00	04:00
Total	07:30	18:00	06:00

Notes

Comments

Tue Oct 18, 2022

Full Length (7:30 AM-9:30 AM, 2 PM-6 PM) All Classes (Motorcycles, Lights, Single-Unit Trucks, Articulated Trucks, Buses, Pedestrians, Bicycles on Road, Bicycles on Crosswalk)

All Movements

ID: 1012903, Location: 48.508672, -123.358434,

Site Code: TIN001609



McElhanney

Provided by: McElhanney Kamloops 710 Laval Crescent, Kamloops, BC, V2C5P3, CA

Leg	Cordova	a Bay Rd				No access, Sidewalk or	nly	Cordova	Bay Rd				Galey Wa	ny				
Direction	Southbo					Westbound		Northbo	-				Eastbound					
Time	R	T	U	App Pe	ed*	Арр	Ped*	Т	L	U	App	Ped*	R	L	U	Арр	Ped*	Int
2022-10-18 7:30AM	2	66	0	68	0	0	0	73	2	0	75	0	6	1	0	7	0	150
7:45AM	1	91	0	92	0	0	0	91	0	0	91	0	4	3	0	7	1	190
Hourly Total	3	157	0	160	0	0	0	164	2	0	166	0	10	4	0	14	1	340
8:00AM	4	130	0	134	0	0	0	72	1	0	73	0	6	1	0	7	2	214
8:15AM	3	98	0	101	0	0	0	76	2	0	78	2	9	0	0	9	5	188
8:30AM	3	105	0	108	0	0	1	92	7	0	99	0	9	3	0	12	1	219
8:45AM	0	91	0	91	0	0	0	105	2	0	107	0	8	3	0	11	3	209
Hourly Total	10	424	0	434	0	0	1	345	12	0	357	2	32	7	0	39	11	830
9:00AM	1	99	0	100	0	0	0	67	5	0	72	1	4	4	0	8	1	180
9:15AM	0	64	0	64	0	0	0	53	3	0	56	0	2	4	0	6	1	126
Hourly Total	1	163	0	164	0	0	0	120	8	0	128	1	6	8	0	14	2	306
2:00PM	2	79	0	81	0	0	0	91	3	0	94	0	3	3	0	6	1	
2:15PM	0	75	0	75	0	0	0	76	5	0	81	1	2	2	0	4	1	
2:30PM	3	104	0	107	0	0	0	79	4	0	83	0	4	2	0	6	0	
2:45PM	2	109	0	111	0	0	0	89	2	0	91	0	10	3	0	13	0	215
Hourly Total	7	367	0	374	0	0	0	335	14	0	349	1	19	10	0	29	2	752
3:00PM	4	91	0	95	0	0	0	115	5	0	120	0	2	2	0	4	3	219
3:15PM	2	121	0	123	0	0	0	132	5	0	137	0	7	4	0	11	3	271
3:30PM	1	90	0	91	0	0	0	122	3	0	125	2	7	4	0	11	4	227
3:45PM	3	106	0	109	0	0	0	131	4	0	135	4	6	2	0	8	0	252
Hourly Total	10	408	0	418	0	0	0	500	17	0	517	6	22	12	0	34	10	969
4:00PM	5	117	0	122	0	0	0	126	4	0	130	0	5	1	0	6	0	258
4:15PM	3	115	0	118	0	0	0	155	0	0	155	0	7	3	0	10	1	283
4:30PM	4	104	0	108	0	0	0	122	7	0	129	0	7	1	0	8	1	
4:45PM	5	122	0	127	0	0	0	103	5	0	108	1	5	2	0	7	0	242
Hourly Total	17	458	0	475	0	0	0	506	16	0	522	1	24	7	0	31	2	1028
5:00PM	3	104	0	107	0	0	0	126	5	0	131	0	4	2	0	6	1	244
5:15PM	3	119	0	122	0	0	0	84	4	0	88	2	6	4	0	10	2	
5:30PM	2	82	0	84	0	0	0	73	4	0	77	1	4	3	0	7	1	168
5:45PM	0	67	0	67	0	0	0	101	4	0	105	1	3	2	0	5	2	
Hourly Total	8	372	0	380	0	0	0	384	17	0	401	4	17	11	0	28	6	809
Total	56	2349	0	2405	0	0	1	2354	86	0	2440	15	130	59	0	189	34	5034
% Approach	2.3%	97.7%	0%	-	-	-	-	96.5%	3.5% ()%	-	-	68.8% 3	31.2% 0	%	-	-	-
% Total	1.1%	46.7%	0%	47.8%	-	0%	-	46.8%	1.7% ()%	48.5%	-	2.6%	1.2% 0	%	3.8%	-	-
Motorcycles	1	28	0	29	-	0	-	22	0	0	22	-	2	0	0	2	-	53
% Motorcycles	1.8%	1.2%(0%	1.2%	-	-	-	0.9%	0% ()%	0.9%	-	1.5%	0% 0	%	1.1%	-	1.1%
Lights	54	2270	0	2324	-	0	-	2277	85	0	2362	-	123	58	0	181	-	4867
% Lights	96.4%	96.6%	0%	96.6%	-	-	-	96.7%	98.8% ()%	96.8%	-	94.6% 9	98.3% 0	%	95.8%	-	96.7%
Single-Unit Trucks	0		0	28	-	0	-	29	0	0	29	-	1	0	0	1	-	58
% Single-Unit Trucks	0%	1.2%(0%	1.2%	-	-	-	1.2%	0% ()%	1.2%	-	0.8%	0% 0	%	0.5%	-	1.2%
Articulated Trucks	0	4	0	4	-	0	-	3	0	0	3	-	0	0	0	0	-	7
% Articulated Trucks	0%	0.2%	0%	0.2%	-	-	-	0.1%	0% ()%	0.1%	-	0%	0% 0	%	0%	-	0.1%
Buses	0	12	0	12	-	0	-	13	0		13	-	2		0	2	-	27
% Buses	0%	0.5%	0%	0.5%	-	-	-	0.6%	0% (0.5%	-	1.5%	0% 0	%	1.1%	-	0.5%
Bicycles on Road	1	7	0	8	-	0	-	10	1	0	11	-	2	1	0	3	-	22
% Bicycles on Road	1.8%	0.3% (0%	0.3%	-	-	-	0.4%	1.2% ()%	0.5%	-	1.5%	1.7% 0	%	1.6%	-	0.4%
Pedestrians	-	-	-	-	0	-	1	-	-	-	-	15	-	-	-	-	32	
% Pedestrians	-	-	-	-	-	-	100%	-	-	-	-	100%	-	-	-	-	94.1%	-
Bicycles on Crosswalk	-	-	-	-	0	-	0	-	-	-	-	0	-	-	-	-	2	
% Bicycles on Crosswalk	-	-	-	-	-	-	0%	-	-	-	-	0%	-	-	-	-	5.9%	-

*Pedestrians and Bicycles on Crosswalk. L: Left, R: Right, T: Thru, U: U-Turn

Tue Oct 18, 2022

Full Length (7:30 AM-9:30 AM, 2 PM-6 PM) All Classes (Motorcycles, Lights, Single-Unit Trucks, Articulated Trucks, Buses, Pedestrians, Bicycles on Road, Bicycles on Crosswalk) All Movements

ID: 1012903, Location: 48.508672, -123.358434,

Site Code: TIN001609

Total: 331 189 Out: 142

In: 189

[W] Galey Way



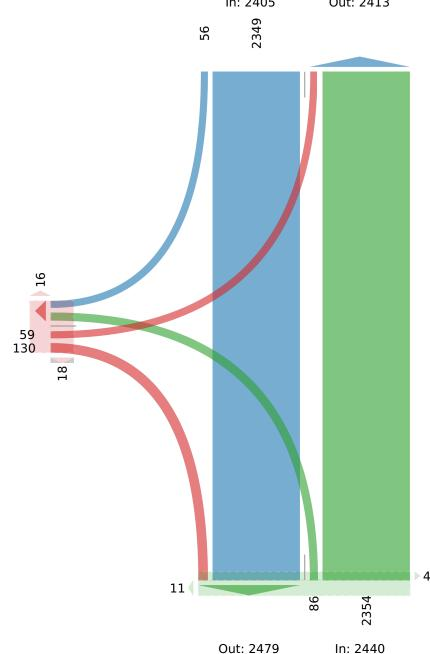
McElhanney

Provided by: McElhanney Kamloops 710 Laval Crescent, Kamloops, BC, V2C5P3, CA

[N] Cordova Bay Rd

Total: 4818

In: 2405 Out: 2413



Out: 2479 Total: 4919

[S] Cordova Bay Rd

Tue Oct 18, 2022 AM Peak (8 AM - 9 AM) All Classes (Motorcycles, Lights, Single-Unit Trucks, Articulated Trucks, Buses, Pedestrians, Bicycles on Road, Bicycles on Crosswalk) All Movements

All Movements ID: 1012903, Location: 48.508672, -123.358434,

Site Code: TIN001609



McElhanney

Provided by: McElhanney Kamloops 710 Laval Crescent, Kamloops, BC, V2C5P3, CA

Leg	Cordova	Bay Ro	d			No access, Sidev	walk only	Cordova	Bay Ro	d			Galey W	'ay				
Direction	Southbo	und				Westbound	·	Northbo	und				Eastbour	nd				
Time	R	T	U	App	Ped*	Арр	Ped*	Т	L	U	App	Ped*	R	L	U	Арр	Ped*	Int
2022-10-18 8:00AM	4	130	0	134	0		0	72	1	0	73	0	6	1	0	7	2	214
8:15AM	3	98	0	101	0	0	0	76	2	0	78	2	9	0	0	9	5	188
8:30AM	3	105	0	108	0	0	1	92	7	0	99	0	9	3	0	12	1	219
8:45AM	0	91	0	91	0	0	0	105	2	0	107	0	8	3	0	11	3	209
Total	10	424	0	434	0	0	1	345	12	0	357	2	32	7	0	39	11	830
% Approach	2.3%	97.7%	0%	-	-	-	-	96.6%	3.4%	0%	-	-	82.1%	17.9% ()%	-	-	-
% Total	1.2%	51.1%	0%	52.3%	-	0%	-	41.6%	1.4%	0%	43.0%	-	3.9%	0.8%)%	4.7%	-	-
PHF	0.563	0.815	-	0.808	-	-	-	0.822	0.393	-	0.833	-	0.889	0.583	-	0.813	-	0.946
Motorcycles	1	3	0	4	-	0	-	1	0	0	1	-	0	0	0	0	-	5
% Motorcycles	10.0%	0.7%	0%	0.9%	-	-	-	0.3%	0%	0%	0.3%	-	0%	0% ()%	0%	-	0.6%
Lights	8	410	0	418	-	0	-	336	11	0	347	-	31	7	0	38	-	803
% Lights	80.0%	96.7%	0%	96.3%	-	-	-	97.4%	91.7%	0%	97.2%	-	96.9%	100% ()%	97.4%	-	96.7%
Single-Unit Trucks	0	6	0	6	-	0	-	4	0	0	4	-	0	0	0	0	-	10
% Single-Unit Trucks	0%	1.4%	0%	1.4%	-	-	-	1.2%	0%	0%	1.1%	-	0%	0% ()%	0%	-	1.2%
Articulated Trucks	0	1	0	1	-	0	-	0	0	0	0	-	0	0	0	0	-	1
% Articulated Trucks	0%	0.2%	0%	0.2%	-	-	-	0%	0%	0%	0%	-	0%	0% ()%	0%	-	0.1%
Buses	0	4	0	4	-	0	-	1	0	0	1	-	1	0	0	1	-	6
% Buses	0%	0.9%	0%	0.9%	-	-	-	0.3%	0%	0%	0.3%	-	3.1%	0% ()%	2.6%	-	0.7%
Bicycles on Road	1	0	0	1	-	0	-	3	1	0	4	-	0	0	0	0	-	5
% Bicycles on Road	10.0%	0%	0%	0.2%	-	-	-	0.9%	8.3%	0%	1.1%	-	0%	0% ()%	0%	-	0.6%
Pedestrians	-	-	-	-	0	-	1	-	-	-	-	2	-	-	-	-	11	
% Pedestrians	-	-	-	-	-	-	100%	-	-	-	-	100%	-	-	-	-	100%	-
Bicycles on Crosswalk	-	-	-	-	0	-	0	-	-	-	-	0	-	-	-	-	0	
% Bicycles on Crosswalk	-	-	-	-	-	-	0%	-	-	-	-	0%	-	-	-	-	0%	-

^{*}Pedestrians and Bicycles on Crosswalk. L: Left, R: Right, T: Thru, U: U-Turn

Tue Oct 18, 2022 AM Peak (8 AM - 9 AM)

All Classes (Motorcycles, Lights, Single-Unit Trucks, Articulated Trucks, Buses, Pedestrians, Bicycles on Road, Bicycles on Crosswalk) All Movements

ID: 1012903, Location: 48.508672, -123.358434,

Site Code: TIN001609

Total: 61 39 Out: 22

ln: 39

[W] Galey Way



McElhanney

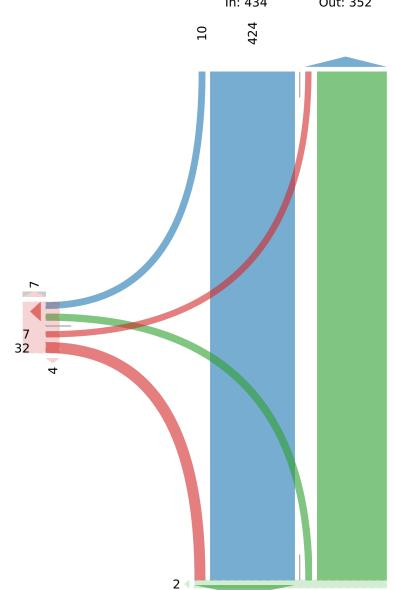
Provided by: McElhanney Kamloops 710 Laval Crescent, Kamloops, BC, V2C5P3, CA

[N] Cordova Bay Rd

Total: 786

In: 434

Out: 352



Out: 456 In: 357 Total: 813

[S] Cordova Bay Rd

12

345

Tue Oct 18, 2022 PM Peak (3:45 PM - 4:45 PM) - Overall Peak Hour All Classes (Motorcycles, Lights, Single-Unit Trucks, Articulated Trucks, Buses, Pedestrians, Bicycles on Road, Bicycles on Crosswalk)

All Movements

ID: 1012903, Location: 48.508672, -123.358434,

Site Code: TIN001609



McElhanney

Provided by: McElhanney Kamloops 710 Laval Crescent, Kamloops, BC, V2C5P3, CA

Leg	Cordov	a Bay R	Rd			No access, Sidev	valk only	Cordova	Bay R	d			Galey W	'ay				
Direction	Southb	ound				Westbound		Northbo	und				Eastboui	nd				
Time	R	T	U	Арр	Ped*	Арр	Ped*	Т	L	U	App	Ped*	R	L	U	App	Ped*	Int
2022-10-18 3:45PM	3	106	0	109	0	0	0	131	4	0	135	4	6	2	0	8	0	252
4:00PM	5	117	0	122	0	0	0	126	4	0	130	0	5	1	0	6	0	258
4:15PM	3	115	0	118	0	0	0	155	0	0	155	0	7	3	0	10	1	283
4:30PM	4	104	0	108	0	0	0	122	7	0	129	0	7	1	0	8	1	245
Total	15	442	0	457	0	0	0	534	15	0	549	4	25	7	0	32	2	1038
% Approach	3.3%	96.7%	0%	-	-	-	-	97.3%	2.7%	0%	-	-	78.1%	21.9%	0%	-	-	-
% Total	1.4%	42.6%	0%	44.0%	-	0%	-	51.4%	1.4%	0%	52.9%	-	2.4%	0.7%	0%	3.1%	-	-
PHF	0.750	0.944	-	0.936	-	-	-	0.862	0.536	-	0.886	-	0.857	0.583	-	0.775	-	0.917
Motorcycles	0	6	0	6	-	0	-	2	0	0	2	-	0	0	0	0	-	8
% Motorcycles	0%	1.4%	0%	1.3%	-	-	-	0.4%	0%	0%	0.4%	-	0%	0%	0%	0%	-	0.8%
Lights	15	426	0	441	-	0	-	519	15	0	534	-	24	7	0	31	-	1006
% Lights	100%	96.4%	0%	96.5%	-	-	-	97.2%	100%	0%	97.3%	-	96.0%	100%	0%	96.9%	-	96.9%
Single-Unit Trucks	0	5	0	5	-	0	-	7	0	0	7	-	0	0	0	0	-	12
% Single-Unit Trucks	0%	1.1%	0%	1.1%	-	-	-	1.3%	0%	0%	1.3%	-	0%	0%	0%	0%	-	1.2%
Articulated Trucks	0	2	0	2	-	0	-	1	0	0	1	-	0	0	0	0	-	3
% Articulated Trucks	0%	0.5%	0%	0.4%	-	-	-	0.2%	0%	0%	0.2%	-	0%	0%	0%	0%	-	0.3%
Buses	0	3	0	3	-	0	-	2	0	0	2	-	0	0	0	0	-	5
% Buses	0%	0.7%	0%	0.7%	-	-	-	0.4%	0%	0%	0.4%	-	0%	0%	0%	0%	-	0.5%
Bicycles on Road	0	0	0	0	-	0	-	3	0	0	3	-	1	0	0	1	-	4
% Bicycles on Road	0%	0%	0%	0%	-	-	-	0.6%	0%	0%	0.5%	-	4.0%	0%	0%	3.1%	-	0.4%
Pedestrians	-	-	-	-	0	-	0	-	-	-	-	4	-	-	-	-	2	
% Pedestrians	-	-	-	-	-	-	-	-	-	-	-	100%	-	-	-	-	100%	-
Bicycles on Crosswalk	-	-	-	-	0	-	0	-	-	-	-	0	-	-	-	-	0	
% Bicycles on Crosswalk	-	-	-	-	-	-	-	-	-	-	-	0%	-	-	-	-	0%	-

^{*}Pedestrians and Bicycles on Crosswalk. L: Left, R: Right, T: Thru, U: U-Turn

Tue Oct 18, 2022

PM Peak (3:45 PM - 4:45 PM) - Overall Peak Hour All Classes (Motorcycles, Lights, Single-Unit Trucks, Articulated Trucks, Buses, Pedestrians, Bicycles on Road, Bicycles on Crosswalk) All Movements

ID: 1012903, Location: 48.508672, -123.358434,

Site Code: TIN001609

[W] Galey Way

In: 32



McElhanney

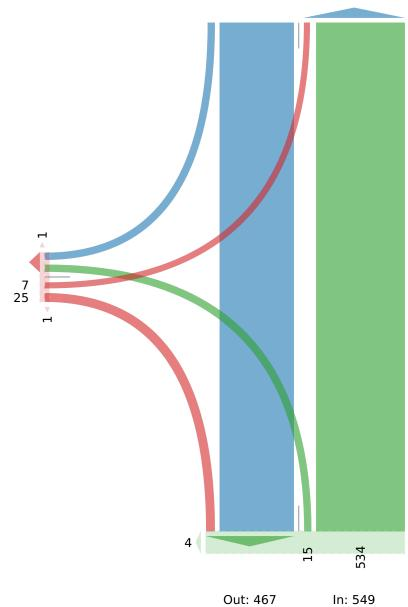
Provided by: McElhanney Kamloops 710 Laval Crescent, Kamloops, BC, V2C5P3, CA

[N] Cordova Bay Rd

Total: 998

In: 457 Out: 541





Total: 1016

[S] Cordova Bay Rd